MINING AND BIODIVERSITY IN DRC – CHALLENGES & OPPORTUNITIES

ABCG Extractives Working Group
12 October 2011







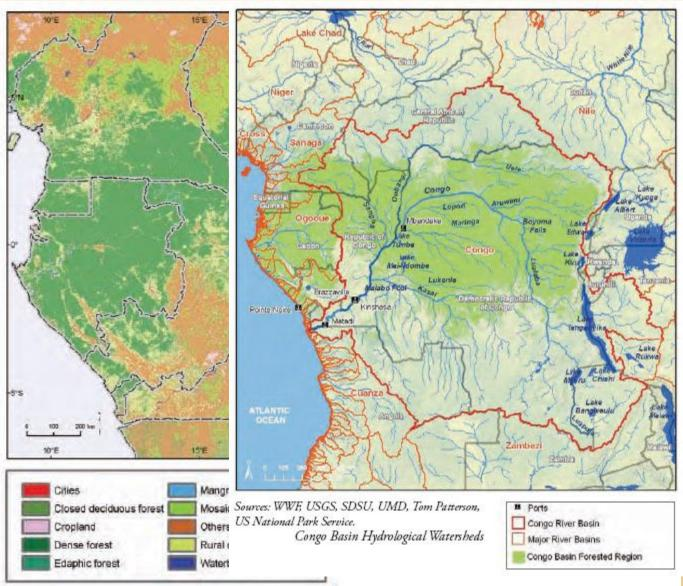








DEMOCRATIC REPUBLIC OF CONGO

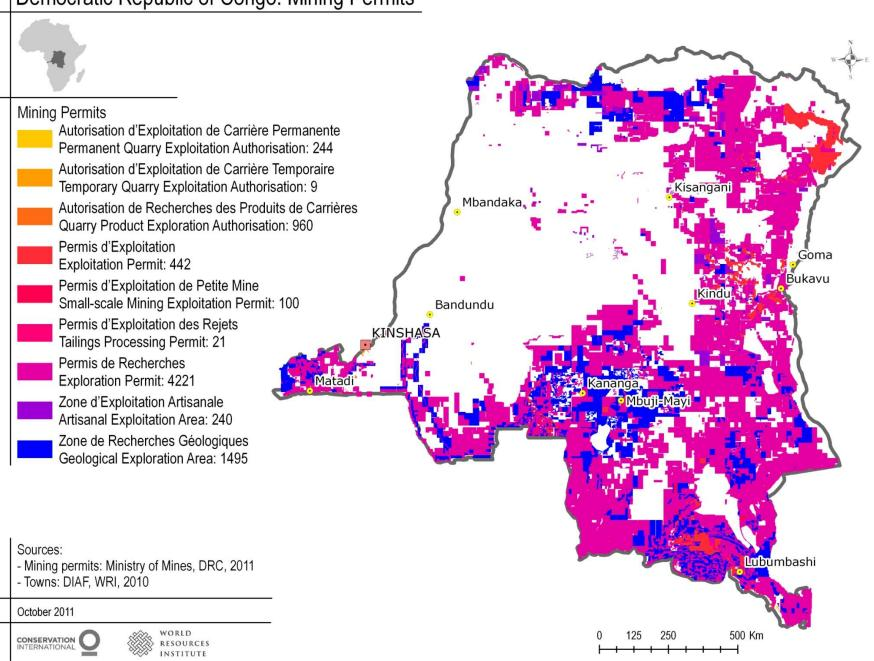


- Size: 2,345,000 sq km (size of US East of MS)
- 52% of dense forests of central Africa
- Highest level of biodiversity in Africa
- × Pop: 72 mill
- History of armed conflict

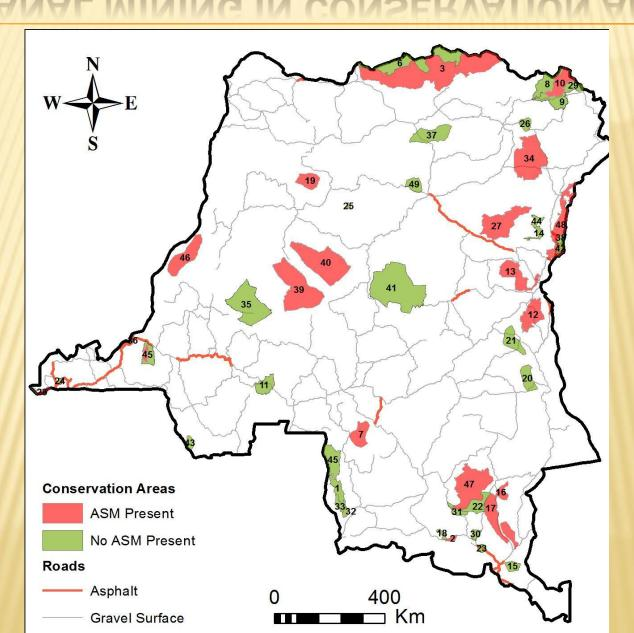


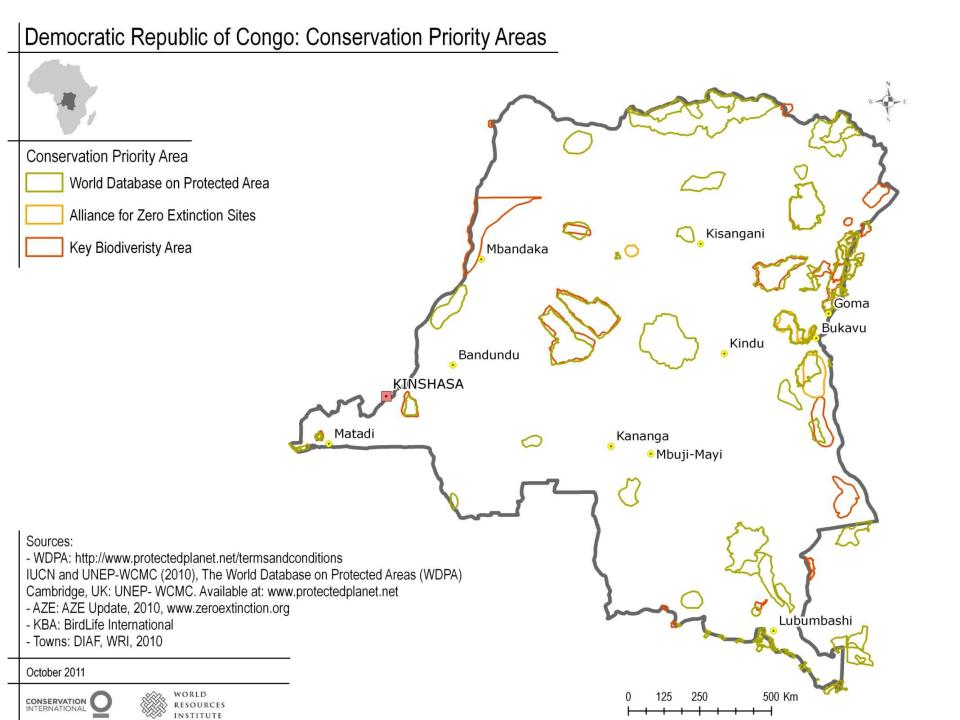
Sources: UCL, JRC, SDSU, and FORAF

Democratic Republic of Congo: Mining Permits

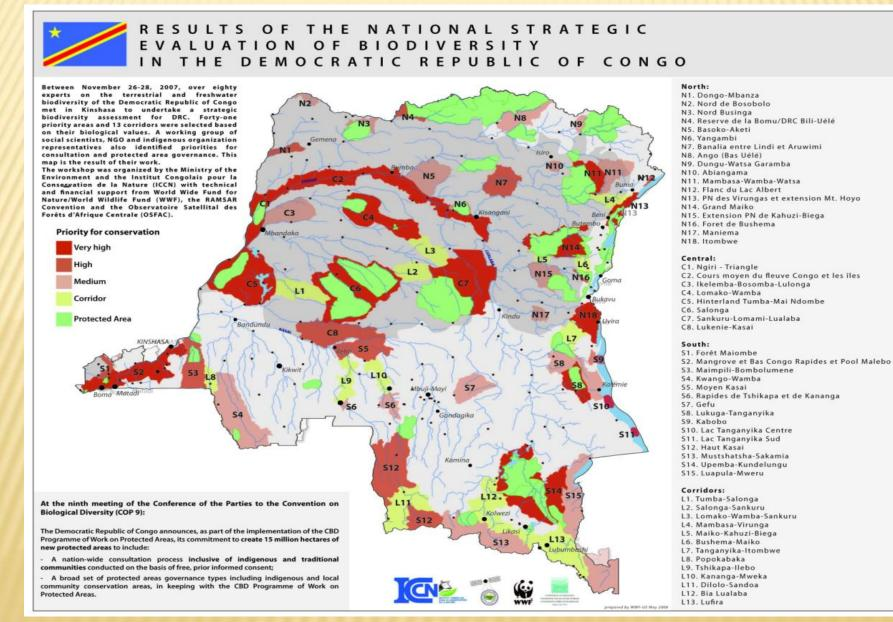


ARTISANAL MINING IN CONSERVATION AREAS





PRIORITY BIODIVERSITY AREAS



Democratic Republic of Congo: Mining Permits on Conservated Priority Area Mining permit Mining permit Mining permit located in a conservated priority area Kisangani Conservation Priority Area Mbandaka World Database on Protected Area Key Biodiveristy Area Goma Bukavu Alliance for Zero Extinction Sites Kindu Bandundu KINSHASA Matadi Kananga Mbuji-Mayi Sources: - WDPA: http://www.protectedplanet.net/termsandconditions IUCN and UNEP-WCMC (2010), The World Database on Protected Areas (WDPA) Cambridge, UK: UNEP- WCMC. Available at:www.protectedplanet.net - KBA: BirdLife International - AZE: AZE Update, 2010, www.zeroextinction.org - Towns: DIAF, WRI, 2010 Lubumbashi - Mining permits: Ministry of Mines, DRC, 2011 - Towns: DIAF, WRI, 2010 October 2011 WORLD 500 Km CONSERVATION

LEGAL CONTEXT

- Principles of Environmental Protection Law
- New Mining Code 11 July 2002
 - + Contradictions
 - + Lack of clarity
- New laws being developed
 - + Mining code to be revised in 2012 a unique opportunity to inform the process
 - + Conservation law is close to being approved.
- Elections scheduled for 28Nov 2012





"...each resource extraction issuer to include in an annual report of the resource extraction issuer information relating to any payment made by the resource extraction issuer, a subsidiary of the resource extraction issuer, or an entity under the control of the resource extraction issuer to a foreign government of the Federal Government for the purpose of the commercial development of oil, natural gas, or minerals..."

MINING CONCESSIONS OVERLAPPING WITH CONSERVATION PRIORITY AREAS

4,164 Concessions in 2011 867 Companies

Total # of companies with titles overlapping with a PA, KBA or AZE*	236	100%
Individuals	53	22%
Unknown companies (excluding individuals)	89	38%
Companies partially or totally owned by a company found on an Xchange place (incl. subsidiaries of)	31	13%

PA = Protected Areas KBA = Kea Biodiversity Areas AZE = Alliance for Zero Extinction Areas

COMPANIES PUBLICLY OWNED

12 companies with overlapping titles with a PA, KBA or AZE are partially or totally owned by an entity required to submit an Annual Report to the SEC

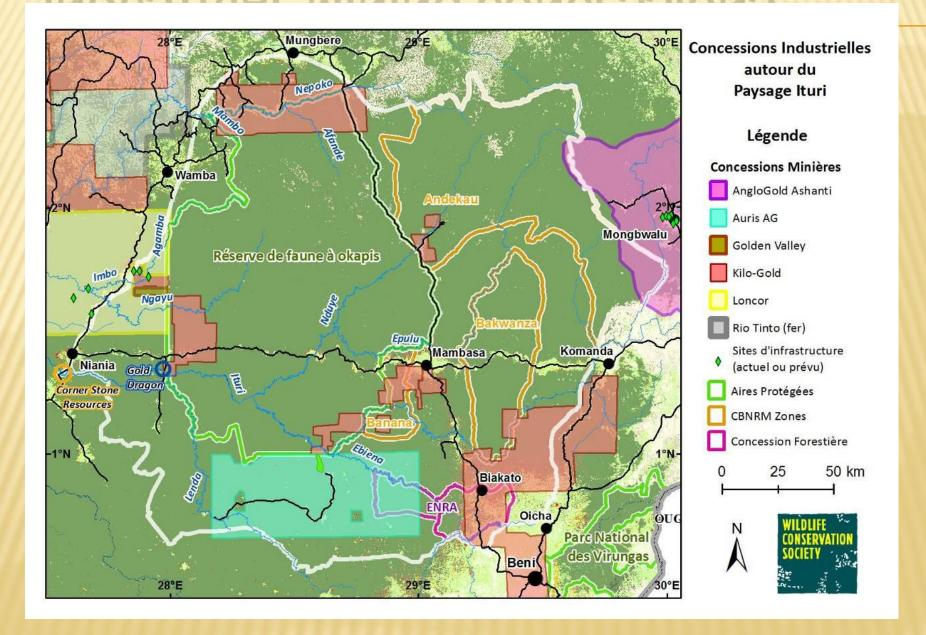
Wholly owned subsidiaries of companies required to submit AR to SEC

ASHANTI GOLDFIELDS KILO
BANRO CONGO MINING Sarl
BHP BILLITON WORLD EXPLORATION
GISOR
RIO TINTO CONGO RDC SPRL
SHAMIKA CONGO KALEHE
TENKE FUNGURUME MINING
Twangiza Mining

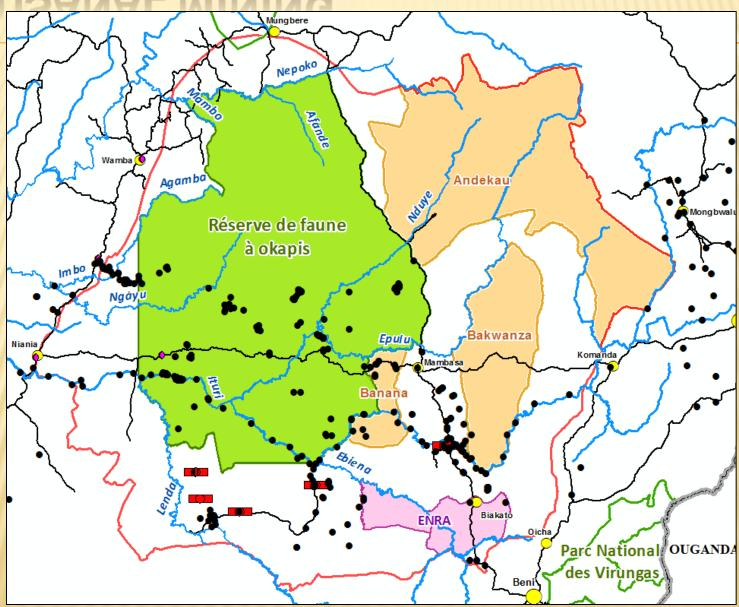
Uncertain cases

SAKIMA
PHELPS DODGE CONGO
MIDAMINES Sprl
LONCOR RESOURCES CONGO Sprl

INDUSTRIAL MINING CONCESSIONS



ARTISANAL MINING





ASM indistinctively affect Protected Areas as well as CBNRM Zones in Ituri LS

OPPORTUNITIES FOR ENGAGEMENT ON MINING AND CONSERVATION (ASM/LSM)

- Corporations
- × Financial institutions e.g. WB
- People engaged in ASM
- National level policy and planning
- International initiatives e.g. DDI, IPIS, Conflict Mineral Initiatives
- Transparency/Access to information
- Learning lessons from Forestry Sector
- Expanding policies related to stock exchanges
- Coordination of effort