





Overview of DRC Program

Richard K. Tshombe

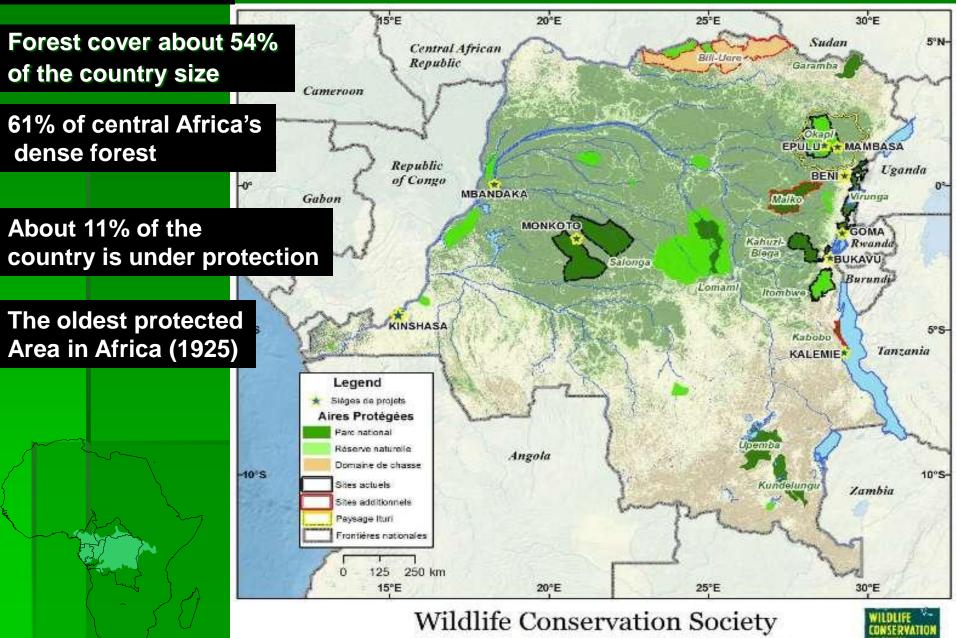






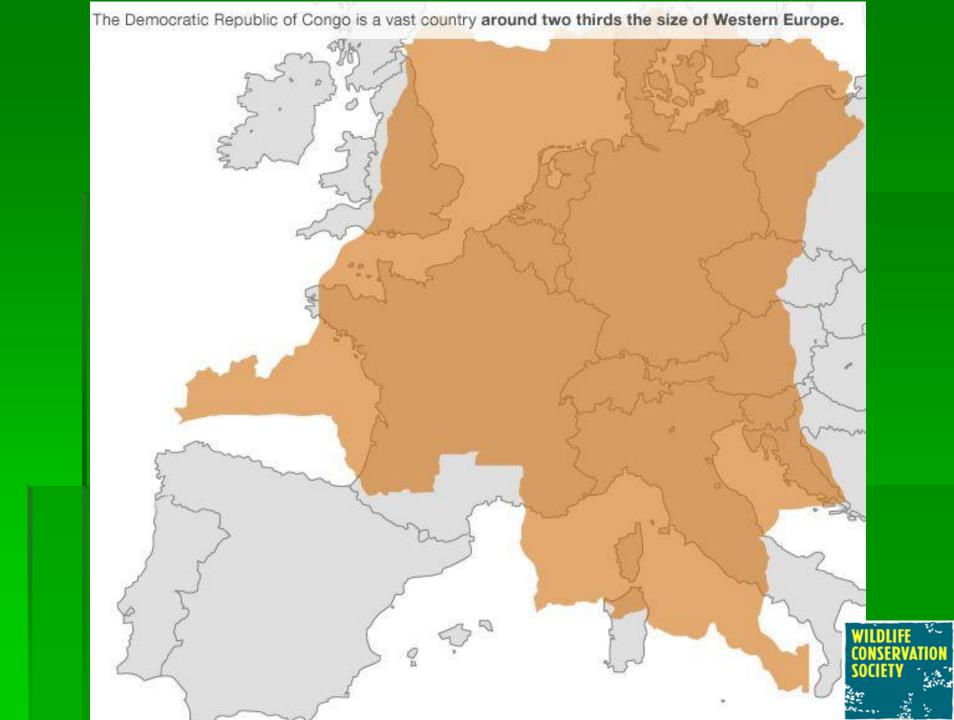
2,345,000 km2

Facts about DRC



Programme République Démocratique du Congo Sites d'intervention





Background



 By far most biologically rich country in Africa with the highest diversity of mammals.

- Size and wide range of habitats make it one of the world's most important centers of biodiversity.
- Globally important mammals species include okapi, chimps, elephant, gorilla (mountain & lowland) and the bonobo (genetically man's closest relative).

Background (cont)

- Primate diversity is second only to that of Brazil with 37 species.
- 1,094 species of birds (23 endemic).
- 415 species of mammals (28 endemic)
- Reptiles (268 species, 33 endemic) and amphibians (80 species, 53 endemic) are poorly known.
- More than 11,000 of higher plants (3,200 endemic).





History of WCS presence in DRC

Presence in DRC since 1985

 1985-2003: Centered around Ituri with sporadic activities in other protected areas (Kahuzi-Biega NP, Itombwe NR, Maiko NP)

2003-to date: Country Program with activities in OFR, Virunga NP, Kahuzi-Biega NP, Salonga NP, Itombwe NR, Kabobo Forest and Mt Hoyo

CARPE Landscapes



USAID Active Grants

WILDLIFE CONSERVATION SOCIETY

Project	Total award (\$)	FY15 (\$)
Ituri	13,600,000.00	3,200,000.00
Salonga	4,972,769.79	1,152,784.43
Virunga	2,377,310.68	551,398.01
MTKB	2,604,123.00	166,050.00
Total (\$)	23,554,204.00	5,520,040.00

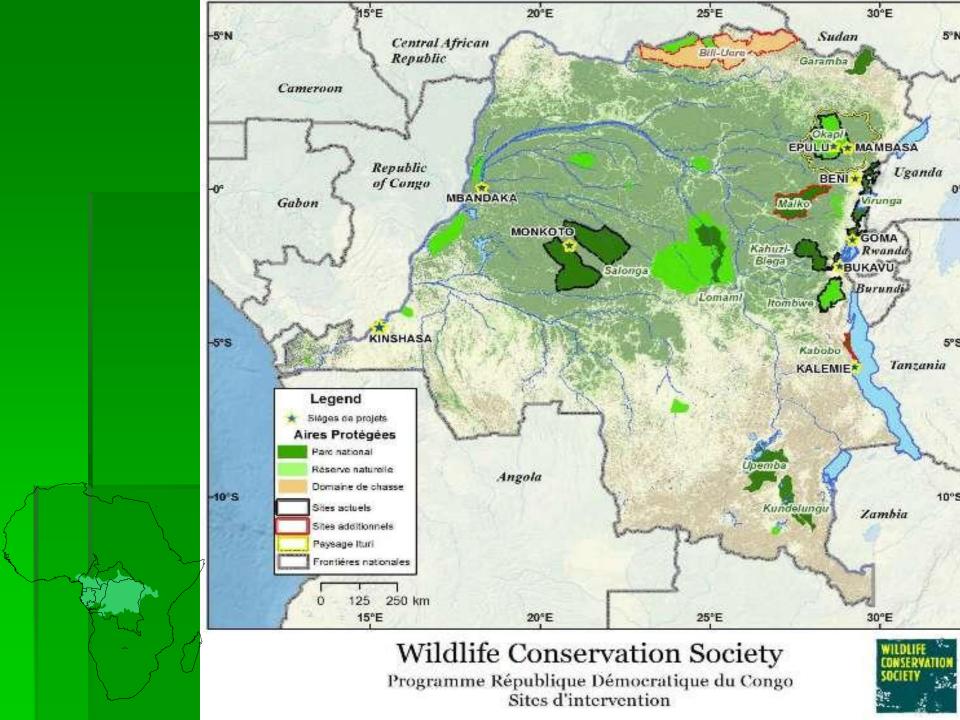
WCS Sites	Target species & habitats	Activities	Staff WILDLIFE CONSERVATION SOCIETY
Ituri	Okapi, elephant, chimps Forest habitat integrity	Bio monitoring, Land use planning, livelihood, CBNRM, SMART	Ituri-62
Virunga (AR)	Great apes, hippo, large predators, elephant Forest habitat integrity	Bio monitoring, land use planning, CBRM (fisheries) and RBM, SMART	Goma-5
Kahuzi-Biega (AR)	Gorilla, elephant Forest habitat integrity	Bio monitoring, law enforcement, livelihoods, SMART	Bukavu-3
Itombwe (AR)	Gorilla, chimps Forest habitat integrity	Bio monitoring, land use planning, SMART	Staff from Goma and Bukavu
Salonga	Bonobo, elephant Forest habitat integrity	Bio monitoring, land use planning (limits demarcation), SMART	Mbandaka-3 Monkoto-12
Kabobo (AR)	Chimps Forest habitat	Participatory mapping,	Kalemie-1

WCS Sites	Target species & habitats	Activities	Staff	
Mont Hoyo	Chimps, Okapis, Forest habitat integrity (esp corridor between Mont Hoyo and Virunga)	Inventories, got new funding from CBFF for a REDD project (april 2015), SMART	1-Staffing in progress	
WILDLIFE CONSERVATION SOCIETY				

Ranking of top 10 WCS conservation sites in DRC

 Priority sites for investment over the next ten years.

 Each site received a score from 1 to 5 for each of the following criteria: threat level, presence/absence of tourism, investment to date, ICCN position on WCS-DRC taking a leading role, size, wilderness, presence of flagship species and biodiversity



Ranking of ton 10 WCS conservation

sites in DRC			
Sites	Score	Rank	
Okapi Faunal Reserve	38	1	
Kabobo Forest	34	2	
Kahuzi-Biega Nat. Park	33.5	2	
Salonga National P.	29	3	

29

28

27

26

26

TBD

3

4

5

6

6

TBD

Itombwe Natural R.

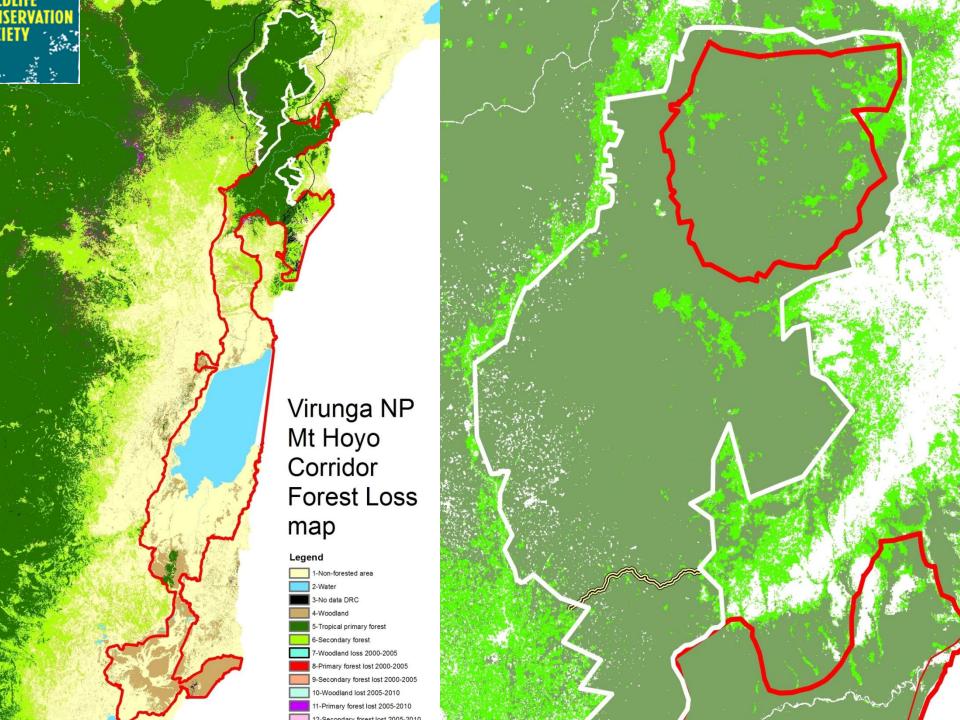
Virunga National P.

Upemba National P.

Bili-Uere/Mont Hoyo

Maiko National P.

Kundelungu National P.





Status of recent WCS biological surveys

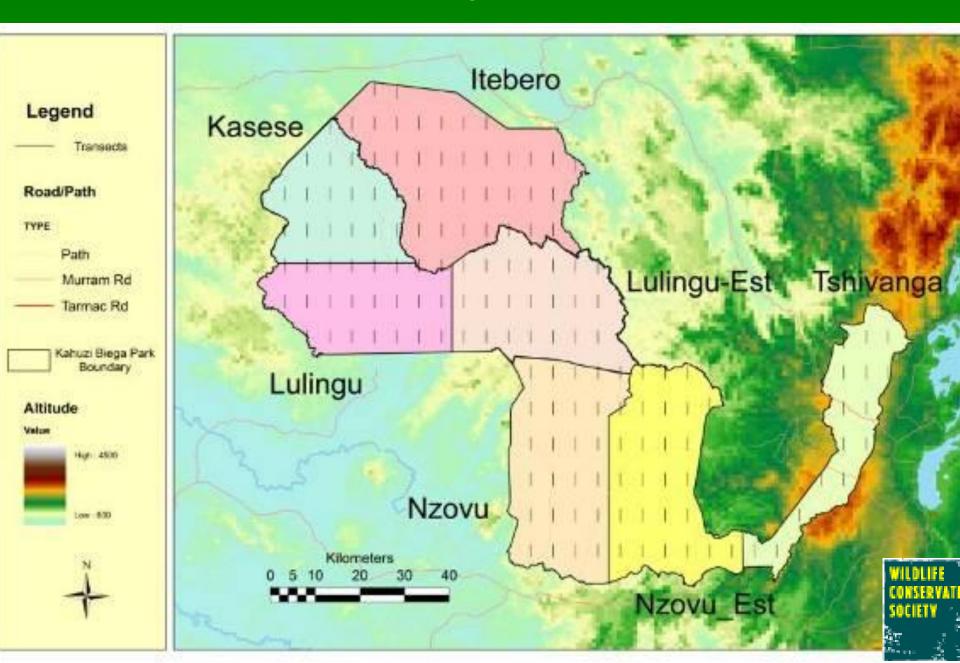
Protected areas/sites	Start period of completion	Report/estimated duration
Mont Hoyo	Done-Dec 2014	Report completed
Virunga NP	Done-Oct 2014	Report completed
Salonga NP	Started May 2015	
Ituri-OFR	Nov-Dec 2015	3 months
Ituri-Mai tatu	Started Mid-April	4 months
block	2015	
Kahuzi-Biega NP	Done in two	Report completed for
	sectors out of 7	Nzovu sector

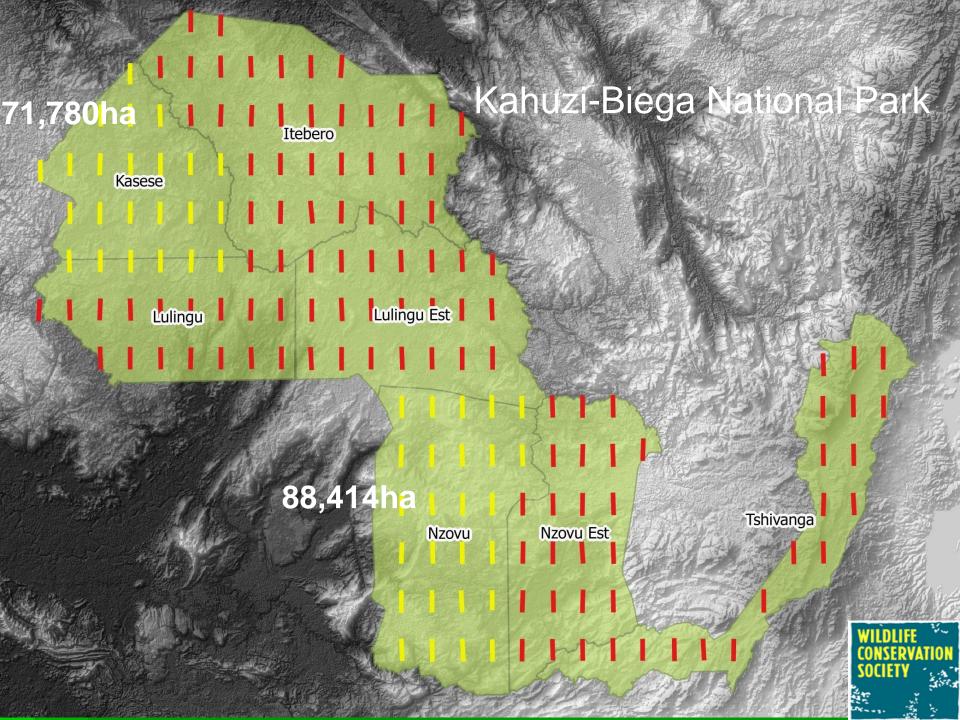
Two examples of recent surveys

- Kahuzi-Biega NP
- Virunga NP



Kahuzi-Biega National Park



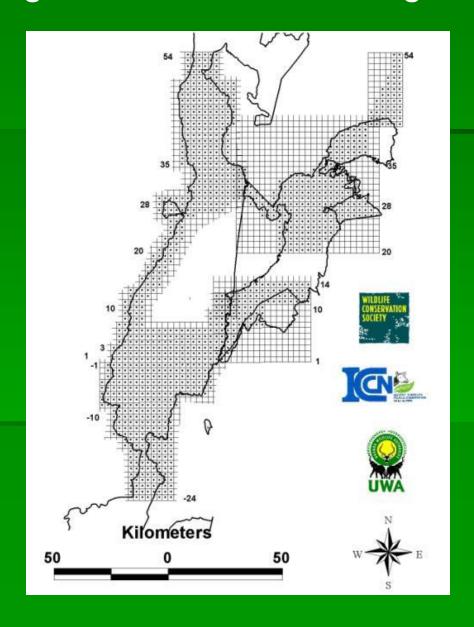


Survey in Nzovu-KBNP: results

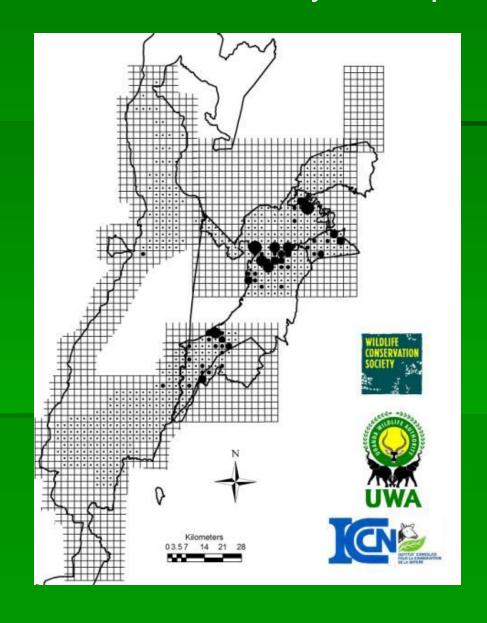
- Gorilla: 16 nets (2 old)
- Chimps: 67 nests (60 recents)
- 82 species of birds
- 290 snares
- 10 mining sites (tin, gold)
- 22 poaching camps



Survey design of the Greater Virunga Landscape



Distribution and relative density of elephant in GVL

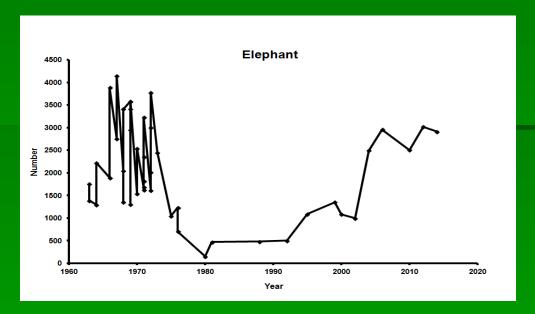


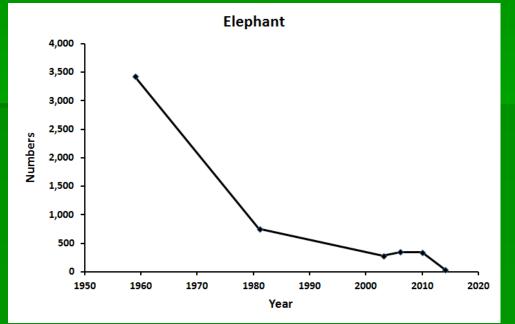
Plot of numbers of elephants for each year since 1963 in QEPA and Virunga







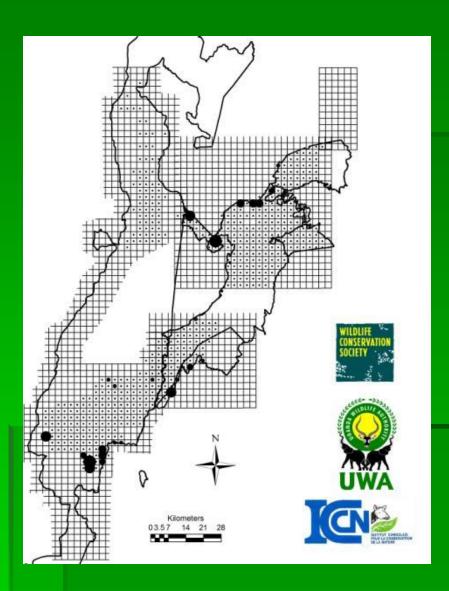


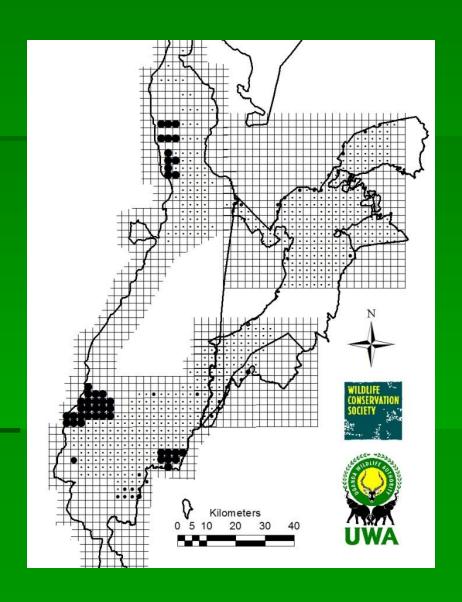


QENP

VINP

Distribution and relative density of human habitation and cultivation





Cultivation

Counts from aerial surveys in Virunga since the late 1950s

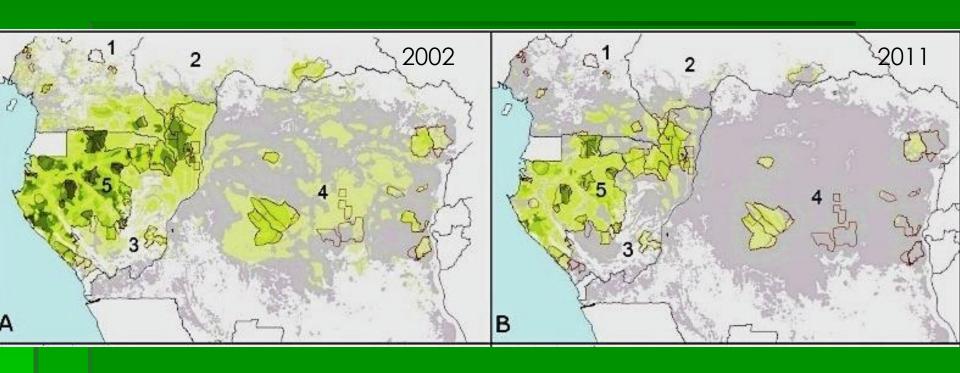
Year	Elephant	Buffalo	Торі	Uganda	Waterbuc	Warthog
				Kob	k	
1959	3,425	28,307	5,939	11,218	2,223	
1981	751	9,715	3,460	10,300	780	
2003	286	2,292	855	12,121	211	
2006	348	3,822	1,353	12,982	374	
2010	347	2,154	1,040	6,954	169	296
2014	35	586	630	4,584	236	227







Elephant crisis in Central Africa



Followed by Robert's presentation Robert? Over to you!

Ituri Landscape, Northeastern DRC

